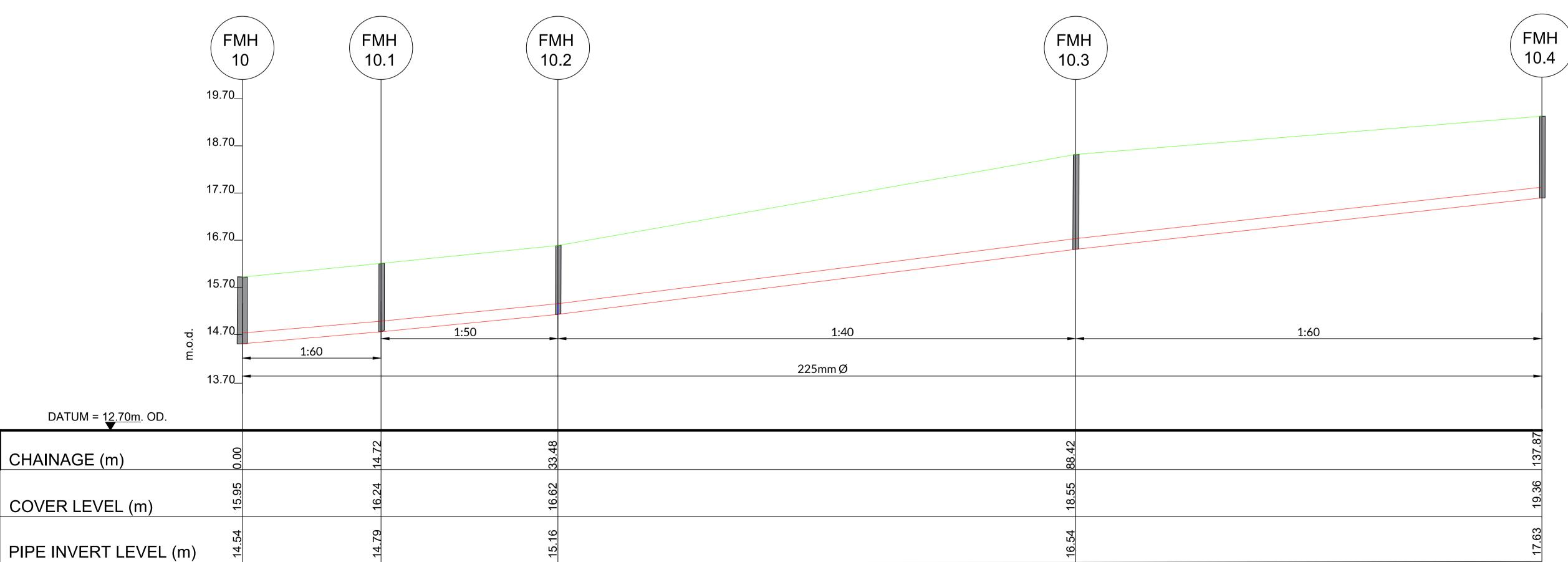


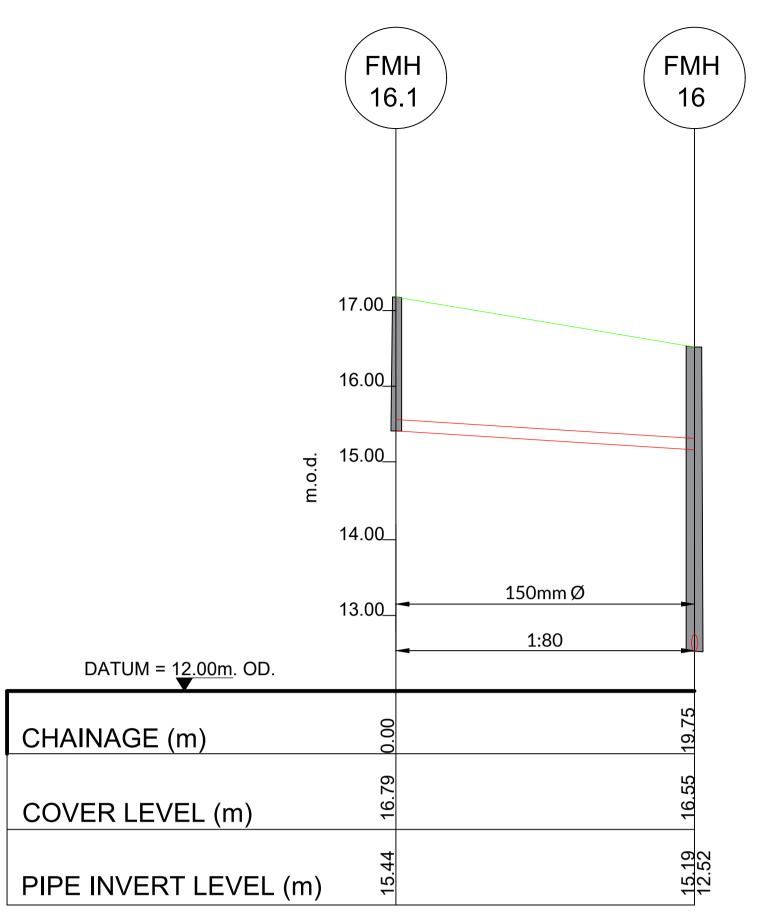
## Foul Sewer Longitudinal Section FMH 7.1- FMH 7

Horizontal Scale = 1:250, Vertical Scale 1:50

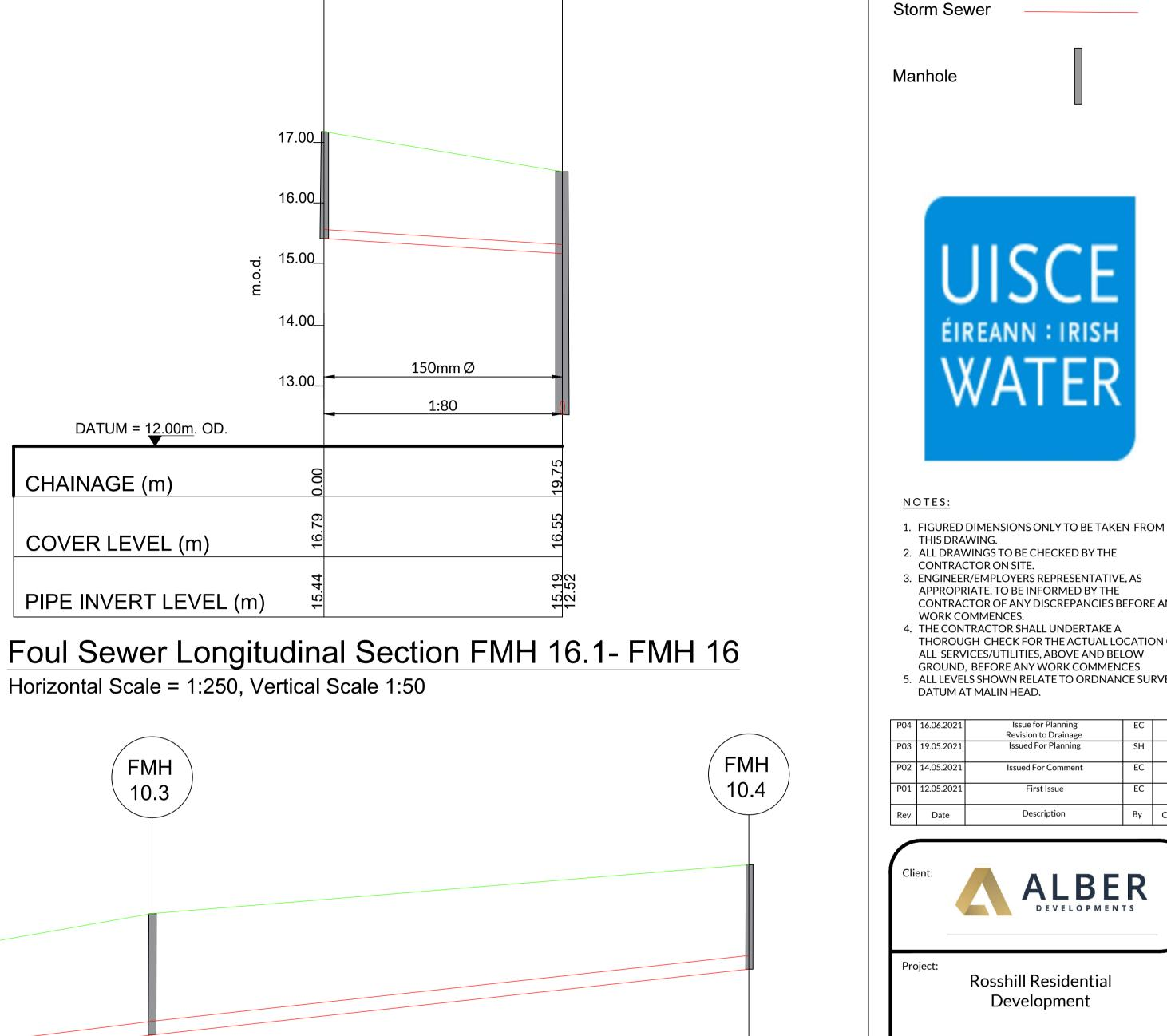


## Foul Sewer Longitudinal Section FMH 10 - FMH 10.4

Horizontal Scale = 1:250, Vertical Scale 1:50



## Foul Sewer Longitudinal Section FMH 16.1- FMH 16



2. ALL DRAWINGS TO BE CHECKED BY THE THOROUGH CHECK FOR THE ACTUAL LOCATION OF ALL SERVICES/UTILITIES, ABOVE AND BELOW GROUND, BEFORE ANY WORK COMMENCES. 5. ALL LEVELS SHOWN RELATE TO ORDNANCE SURVEY DATUM AT MALIN HEAD.

UISCE

ÉIREANN : IRISH

P04	16.06.2021	Issue for Planning	EC	RD
		Revision to Drainage		
P03	19.05.2021	Issued For Planning	SH	RD
P02	14.05.2021	Issued For Comment	EC	SH
P01	12.05.2021	First Issue	EC	SH
Rev	Date	Description	Ву	Chkd.



Rosshill Residential Development

Legend:

Cover Level

Foul Long Sections (Sheet 5 of 7)

Scale @ A1:	As Shown				
Prepared by:	Checked:	Date:			
EC	SH	June 2021			
Project Director:	roject Director: Michael McDonnell				
Drawing Status:	Planning				
Galway, H91 AXK8, Ireland.	airgreen House, Fairgreen Road, alway, 91 AXK8, eland.				
Tel: +353 (0)91 565 211 www.tobin.ie					
than that for which it was originally pre explicitly agreed in writing by TOBIN C	e liable for any use of this document for a pared and provided. Except where specif onsulting Engineers, as copyright holder, nitted in any form and this document sha 2.	no part of this			
Drawing No.: 10	)690-21	L28 P04			